

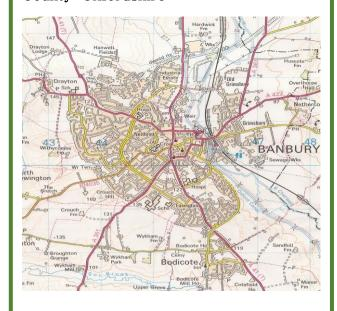




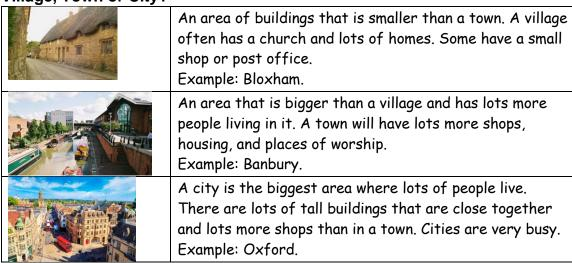
Map of our local area:

Town: Banbury

County: Oxfordshire



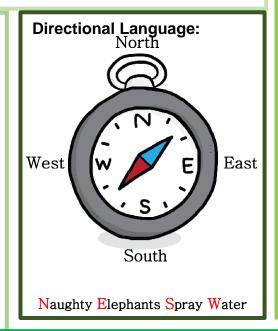
Village, Town or City?



The United Kingdom:

The United Kingdom is made up of 4 countries

Country	Flag	Capital City
England		London
Wales		Cardiff
Scotland	X	Edinburgh
Northern Ireland	*	Belfast



Key vocabulary:

Country

Island

County

City

Town

Village

River

Direction

Compass

North

South

East

West

Address

Map

Physical feature

Human feature

Aerial

Key Questions:

Why do we all have different addresses? What does a map help us to do? What different types of buildings are in our local area? What is different about a physical feature to a human feature?